## BRIDGE DISTRICT

REDBRICK LMD

# ) OF PLACE



Connecting Ward 8, the fastest growing neighborhood in DC, with the Capitol Riverfront, the Bridge District is an urban oasis that both physically and emotionally "bridges" two of the city's burgeoning neighborhoods, offering a unique

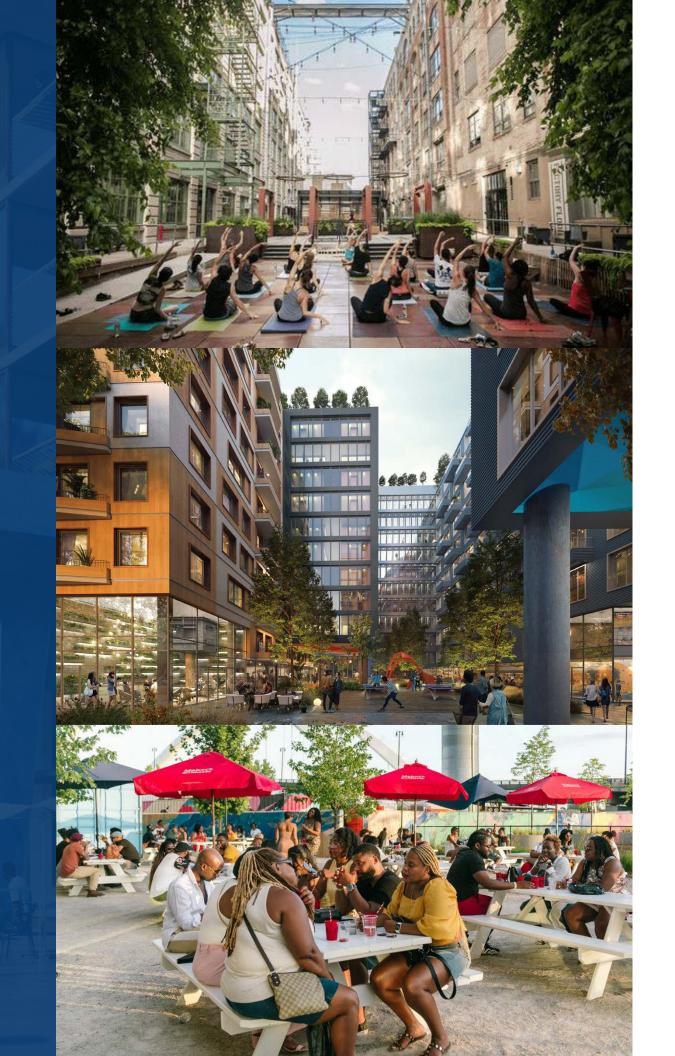
opportunity for both community and commerce to thrive.

With nearly 100 acres of immediately adjacent protected natural landscapes, the Bridge District combines innovative progressive architecture with a modern sustainable lifestyle. Offering dramatic panoramic views of DC and convenient public transit access, the Bridge District will raise the bar for its patrons and the surrounding communities.









# A Day at the Bridge District

Take in the views from the dramatic Douglass Memorial Bridge on a brisk morning jog

Host a Washington Nationals pregame at your apartment overlooking the stadium, and swing by Sandlot for some post-game fun

Relax and unwind watching the Blue Herons skim the river at your waterfront park

Enjoy world class retail and restaurant offerings from thoughtfully sourced local entrepreneurs



Lindsey Barrett's hand drawn "15 Minute Map" was gifted to commemorate the groundbreaking of the first project at the Bridge District.

Connected to the city

#### NATIONAL MALL Washingtor United States Memoria L'Enfan Plaza ARLINGTON NATIONAL CEMETERY Navy Yard / Ballpark 695 THE WHARF Waterfront ARD THE PENTAGON East Potomac Golf Links Audi Field BRIDGE DISTRICI BUZZARD POINT Barry Farm ecreation Center ATIONAI NDING REAGAN ASHINGTON NATIONAL AIRPORT JOINT BASE ANACOSTIA BOLLING CONGRESS HEIGHTS otomac Yard

Connected to the community

Anacostia Community Boathouse

FAIRLAWN

HISTORIC ANACOSTIA

Anacostia

PITOL HILI

ST. ELIZABETHS Congress Heights



Naylor Rd

Southern Ave



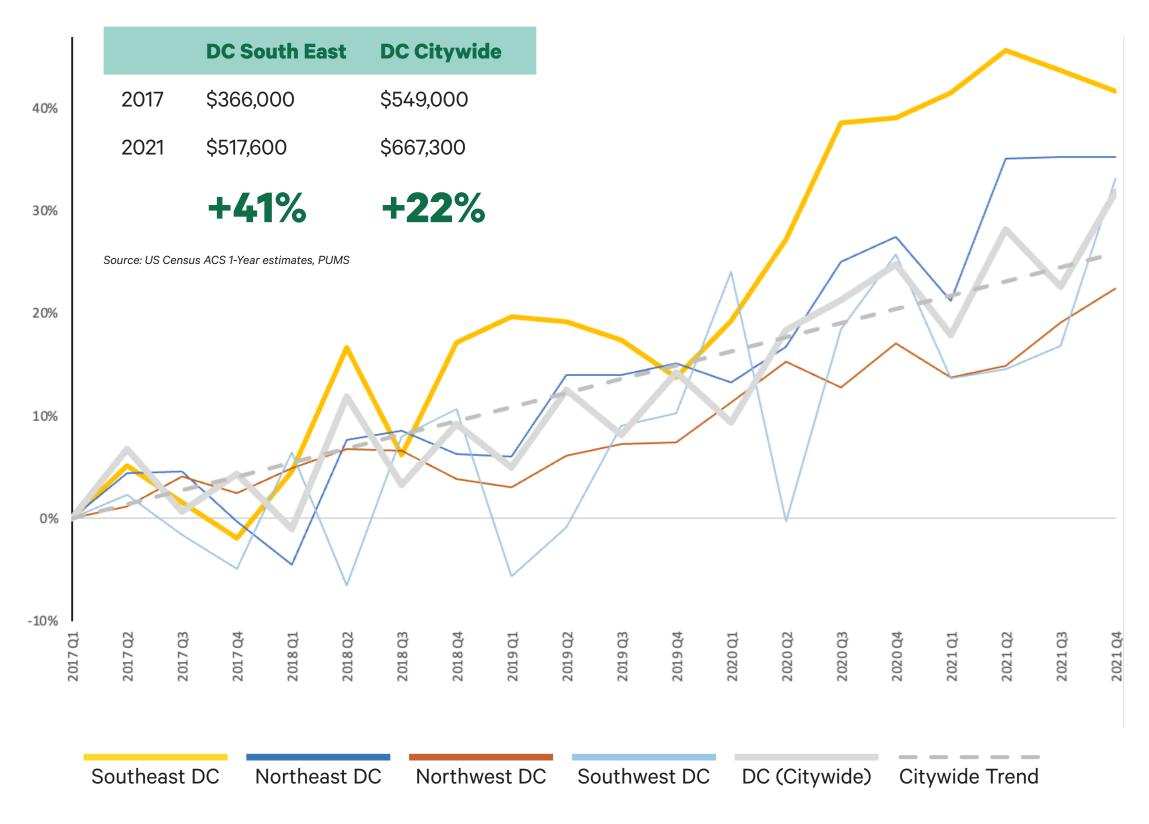


# A place to call home

Over the last 5 years, home values in the neighborhoods surrounding the Bridge District have risen faster than any other part of DC.

Median home sales prices have increased 42% in Southeast DC over the same period; this leads all quadrants of the city and is almost double the citywide average.

#### % Change in Median Home Sales Price, by DC Quandrant (2017-2021)

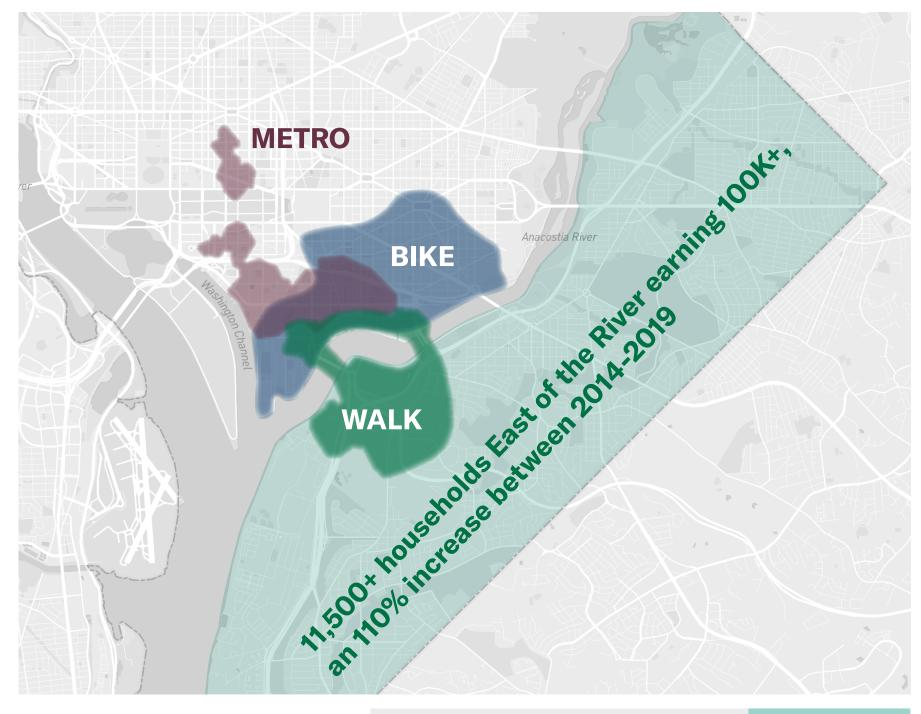




## Unparalleled access to the best of DC

Located on the flourishing Green Line, Bridge District re-centers life as a new hub for DC, and draws from some of the nation's top talent as knowledge workers flock to the surrounding neighborhoods of Shaw, Navy Yards and East of the River.

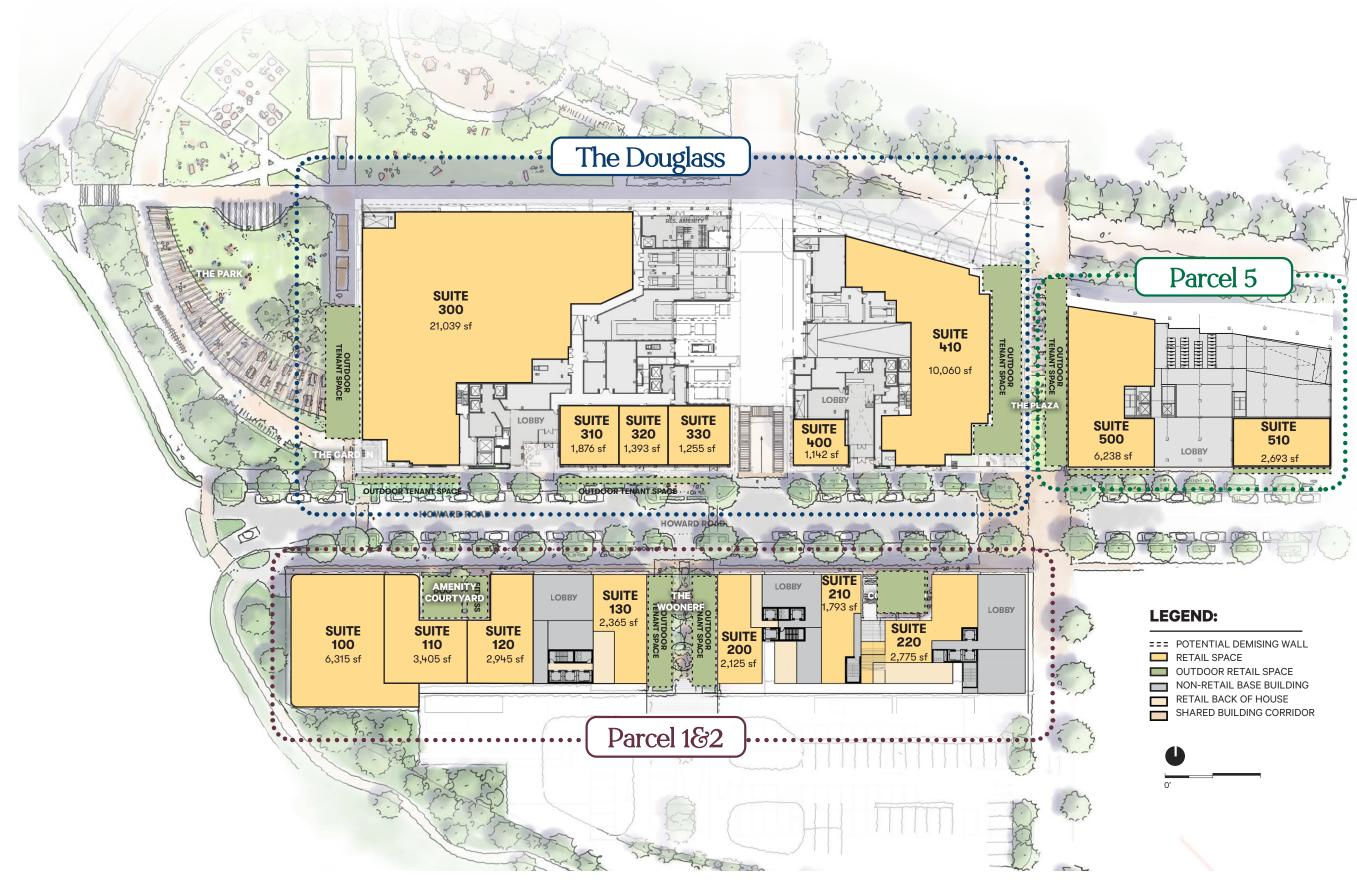
Underground parking and direct access to Metro's Anacostia Station, making it easy to connect the Bridge District to the best of the city's entertainment, restaurants, and art galleries, as well as its lawmakers and key government institutions.



|                                | 20 MINUTES |           |           | East of   |
|--------------------------------|------------|-----------|-----------|-----------|
|                                | Walk       | Bike      | Metro     | the River |
| Residential Population         | 10,116     | 22,096    | 25,772    | 150,517   |
| Median Age                     | 32         | 39        | 37        | 36        |
| Aged 15+ Never Married (%)     | 68%        | 45%       | 54%       | 63%       |
| Avg. Household Size            | 2          | 2         | 2         | 2         |
| Avg. Household Size (Families) | 3          | 3         | 3         | 3         |
| Median HHI                     | \$48,128   | \$161,632 | \$118,312 | \$47,268  |
| Average HHI                    | \$79,207   | \$226,692 | \$162,739 | \$74,024  |



### Master Leasing Plan





| = = = | POTENTIAL DEMISING  |
|-------|---------------------|
|       | RETAIL SPACE        |
|       | OUTDOOR RETAIL SPA  |
|       | NON-RETAIL BASE BUI |
|       | RETAIL BACK OF HOUS |
|       |                     |

#### Public Realm



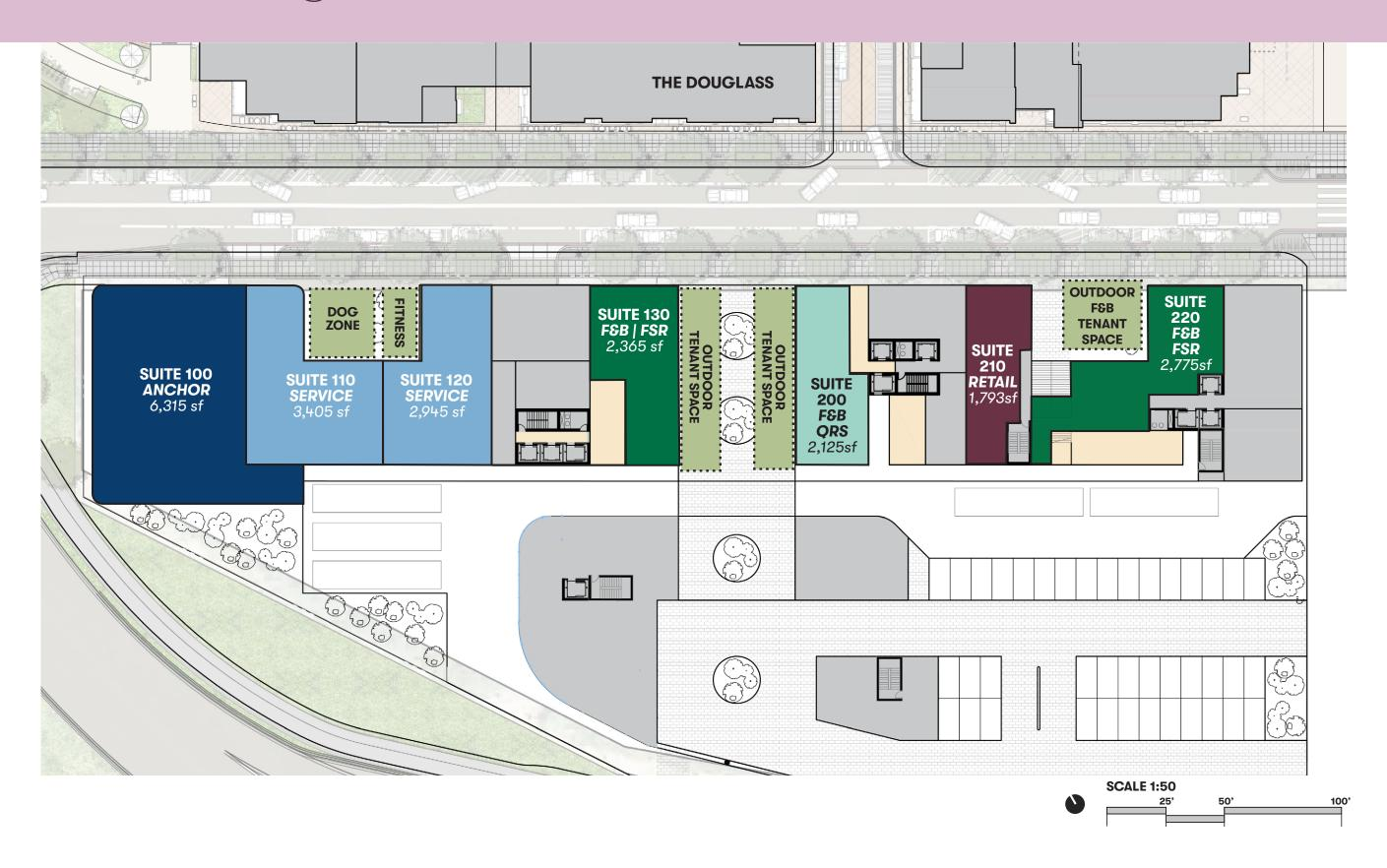


## Merchandising Plan - The Douglass





### Merchandising Plan - Parcel 1&2





### Merchandising Plan - Parcel 5



**SCALE 1:25** 

 $\Delta$ 





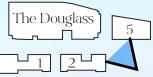
Parcel 1&2: Howard Road East Building



Parcel 5: Howard Rd. Perspective



The Douglass: SW Corner of Howard Road





The Douglass: Aerial from South West




The Douglass: Retail on Central Lane



The Douglass: Retail South East Corner

## Timeline





# Sustainability. Health & Wellness.

Community Engagement.

#### WHO WE ARE

We create transformative buildings and dynamic urban neighborhoods that reflect the way people want to live, work and play in the coming decades

We believe that a keen focus on **visionary** placemaking in addition to impactful environmental and social outcomes creates value for all our stakeholders.

These include **residents** and **tenants**, the city and surrounding community as well as **our investors**.

REDBRICK LMD

#### BRIDGE DISTRICT







**LEASING: GEORGE MOSLE** gmosle@ofplace.com | 301.219.8225